

Tour of the Riviera and Bellinzonese by e-Bike



Departure
BIASCA



Arrival
BELLINZONA

Itinerary features



Typology
Linear



Time required
5H 40



Difficulty
Average





Length
64.05 KM




Unsurfaced
4.5 KM

Close to this route

 [Monte Carasso](#)
[Tibetan bridge "Carase"](#)

 [Monte Carasso](#)
[Quintorno](#)

 [Biasca](#)
[The Pozzón in Osogna](#)

Tips

The itinerary is based on the cycle routes proposed by SwitzerlandMobility, with a number of variants leading to e-bike recharging stations along the way:

- [> E-bike charging point Biasca - FFS Station](#)
- [> E-bike charging point Lodrino - Campo sportivo](#)
- [> E-bike charging point Cresciano - Nucleo](#)
- [> E-bike charging point Arbedo-Castione - Stazione FFS](#)
- [> E-bike charging point Lumino - Nucleo](#)
- [> E-bike charging point Cadenazzo - FELA Ticino](#)
- [> E-bike charging point Monte Carasso](#)
- [> E-bike charging point Gudo - Nucleo](#)
- [> E-bike charging point Bellinzona](#)

Recharging an e-bike is free of charge, faster than a normal recharge and there is no need to have your own charger.

Take a printed copy of our web map with you during your tour just to be on the safe side.

Information

Bellinzona e Valli Turismo

InfoPoint Bellinzonese

Palazzo Civico

CH-6500 Bellinzona

T +41 91 825 21 31

bellinzona@bellinzonaevalli.ch

www.bellinzonaevalli.ch

Bellinzona e Valli Turismo

InfoPoint Biasca e Riviera

Contrada Cavalier Pellanda 4

CH-6710 Biasca

T +41 (0)91 862 33 27

biasca@bellinzonaevalli.ch

www.bellinzonaevalli.ch

Emergency number

 Ticino Soccorso 144

Share your itineraries

#hikeTicino



Download the App for itineraries

You don't know Ticino? The App will help you discover the itineraries closest to you.

modificato

Altitude graph

126 m
Total climb

313 m
Maximum altitude

179 m
Total descent



Login

To save an item as a favorite, you must first log in.

[NOT NOW](#)

[LOGIN](#)